

- 3. CRANE PATH & STEEL OPERATION
- 4. BUILDING 3 GEOPIER OPERATION
- 5. 1.3 UG UTILITY AREA
- 6. SUB LAYDOWN
- 7. CONTRUCTION ACCESS PATHWAY (NCB, OES, CALPORTLAND, BATCHPLANT)
- 8. DECONSTRUCTION AREA
- 9. BUGGY PARKING
- 10. ADDITIONAL LAYDOWN 11. UG UTILITY AREA 1.1

13. REI - PREFAB AREA

12. YELLOW LOT

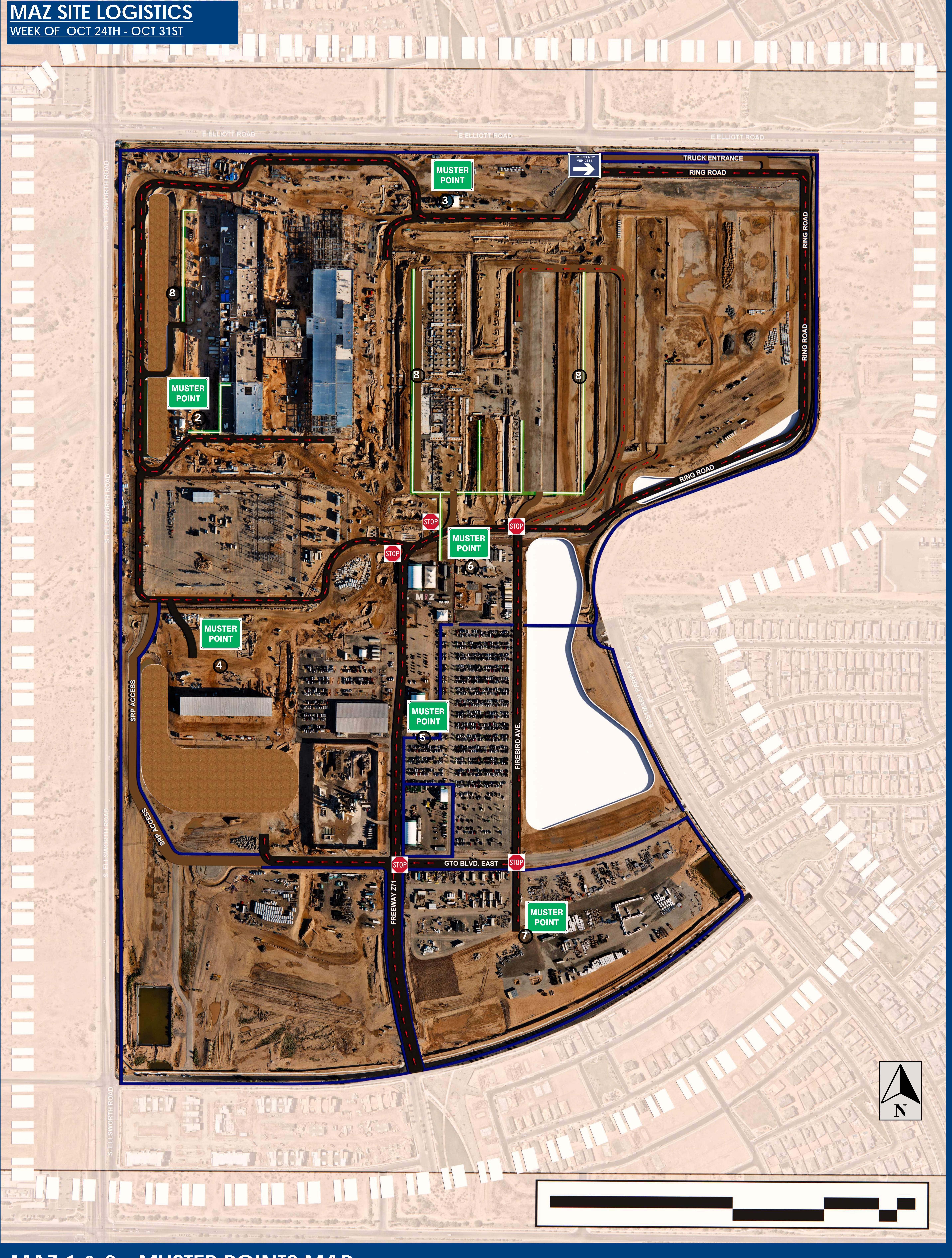
- 16. TRUCK ENTRANCE
- 17. AB STOCK PILE DELIVERIES
- 18. REI 1.0 VAULT AND CONDUIT INSTALL
- (IN PROGRESS)
- 19. AREA 1.6
- 20. SRP PAD
- 21. OWNER SUBSTATION WORK ZONE
- (INPROGRESS) 22. NCB PURPLE LOT
- 23. FUTURE EXCAVATION & STOCKPILE AREA

(CURRENT LAYDOWN YARD & FABRICATION SITE)

24. TEMP. CONTRACTOR LAYDOWN

- 26. SOUTH SITE ENTRANCE
- (NO CONSTRUCTION DELIVERIES)
- 27. AREA 2.5 A 28. DPR CONCRETE
- 29. BATCH PLANT
- 30. CRAFT EXPERIENCE AREA
- 31. STEEL LAYDOWN
- 32. S&R STEEL ERECTION
- 33. 2.3 UG UTILITY
- 34. 2.4 UG UTILITY 35. AREA 2.5 B
- 36. AREA 1.5 37. EXTERIOR WALL LAYDOWN

- GUARD SHACK
- BREAK POINTS
- TOILETS
- CAMERA LOCATION
- ACCESS ACCESS CONTROL POINT
- P ENLARGED VIEW
- G GATE
- DUMPSTER
- MUSTER POINT




MAZ 1 & 2 - MUSTER POINTS MAP

Muster Points

- 2. WEST LUNCH TENT
- (West of Building 1) 3. EAST LUNCH TENT
- 3. EAST LUNCH TENT (North of Building 5)
- 4. IBOS/OWNER SUB STATION
- 5. NCB
- 6. CRAFT EXPERIENCE TENT
 7. SOUTH LAY-DOWN

8. COVERED WALK PATH

SYMBOLS



MUSTER POINTS



EMERGENCY VEHICLE ENTRANCE

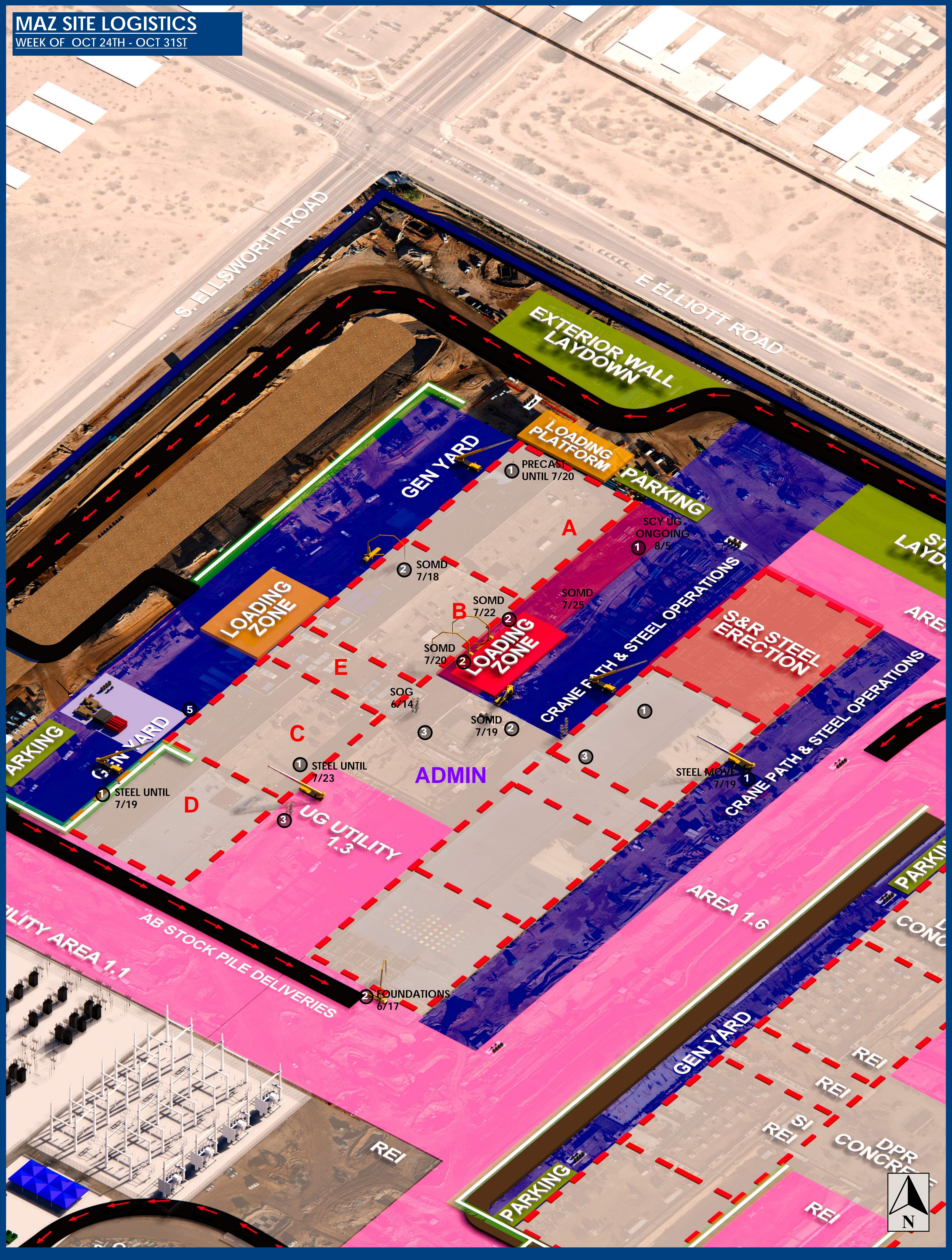


STOP SIGNAGE



LEGENDS

- 1. CRANE
- 2. PUMP TRUCK
- 3. SCAFFOLD STAIR4. ENTRY POINT
- 5. LOADING ZONE



LEGENDS

- 1. CRANE
- 2. PUMP TRUCK
- 3. SCAFFOLD STAIR4. ENTRY POINT
- 5. LOADING ZONE